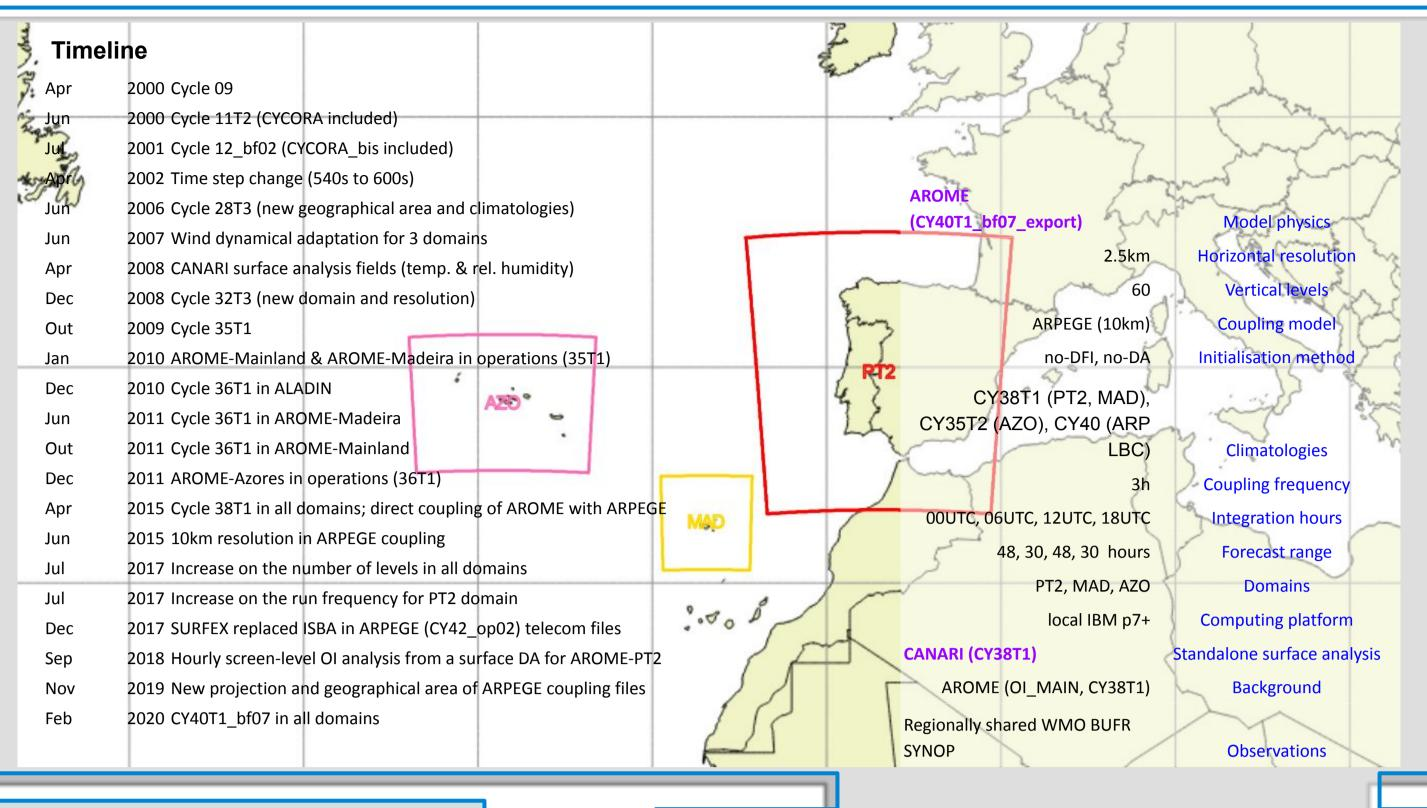


Portuguese status on SRNWP

3rd ACCORD All Staff Workshop, Tallinn, 27-31 March 2023



The Portuguese NWP system(s)

vanda.costa@ipma.pt, manuel.lopes@ipma.pt, ricardo.ramos@ipma.pt, maria.monteiro@ipma.pt, nuno.lopes@ipma.pt

The actual Portuguese (SR)NWP operational system covers a wide geographical area over the North Atlantic region which includes the Iberian Peninsula and Adjacent Atlantic, and the Portuguese Archipelagos of Madeira and Azores. The system is described according to its local application: a **prognostic** component - where the integration of the AROME forecasting model is performed over the three different geographical domains of Mainland (PT2), Madeira (MAD) and Azores (AZO) as the dynamical adaptation of the global model ARPEGE which, provides the initial and lateral boundary conditions; and, a **diagnostic** component - where an hourly CANARI analysis for the PT2 domain, having as first guess a short-term AROME forecast produced by a surface data assimilation (DA) system, is produced. The system is based on a set of ecFlow scripts submitted from a front-end cluster to an HPC IBM platform (see also left middle panel).

Geographical domains of AROME model (left background illustration); timeline of main upgrades (left side of the panel); and detailed information on the operational configurations of the Portuguese (SR)NWP system (right side of the panel).

Combined DA solution for AROME in Portugal



ATOS Bull Sequana X400 series

Acquisition of a new HPC

During 2022, the re-design of the Portuguese NWP system was used to prepare an ITT benchmark. In this way, a new HPC system has been acquired - an ATOS HPC Bull Sequana X430 A5 with:

- 30 computing nodes, each with 2 AMD EPYC[™]7763 processors with 64 cores @
 2.45 GHz and 256 RAM, in a total of 3840 cores;
- 2 login nodes, each with 1 AMD EPYC[™]Milan 7313 processor with 16 cores @ 3.0GHz and 128 GB RAM;
- 2 management nodes, each with 1 AMD EPYC[™] processor with 24 cores @ 2.8GHz and 128 GB RAM ;
- Lustre file system;
- 160 TB raw Lustre storage.

Looking for synergies

maria.monteiro@ipma.pt, lourdes.bugalho@ipma.pt, joao.rio@ipma.pt, manuel.lopes@ipma.pt, nuno.lopes@ipma

During the last year, further efforts have been put to establish *joint-ventures* with the Portuguese universities in NWP.



Open Access Conference Report

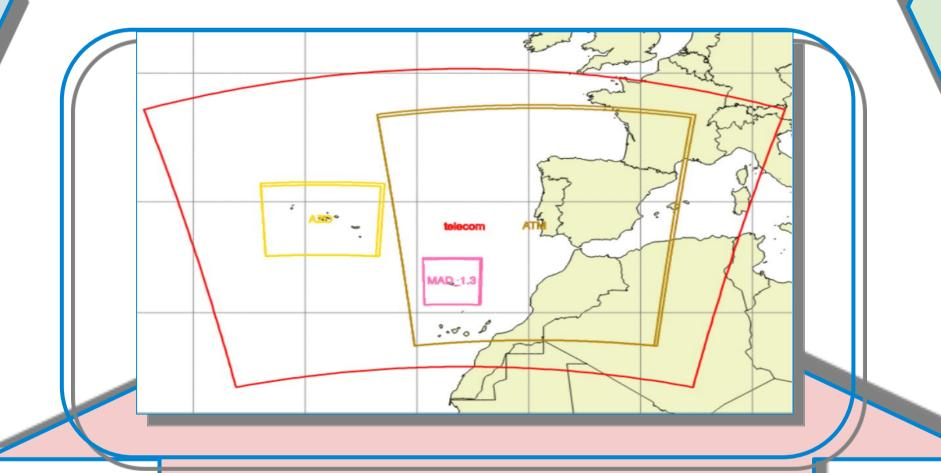
A Review on the Current Status of Numerical Weather Prediction in Portugal 2021: Surface–Atmosphere

Re-design of the Portuguese (SR)NWP system

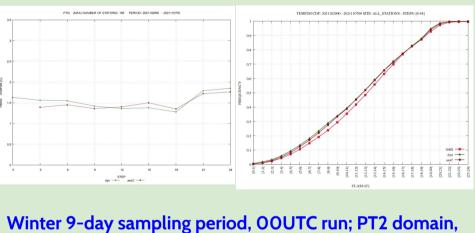
no.lopes@ipma.pt, manuel.lopes@ipma.pt, vanda.costa@ipma.pt, joao.rio@ipma.pt, ricardo.ramos@ipma.pt

maria.monteiro@ipma.pt

Starting in 2022, a re-design of the NWP system will occur in a four-fold process: (1) acquisition of a new HPC which has been accomplished; (2) migration (and porting to CY43T2_bf11) of the current operational system to the new HPC ATOS Bull Sequana (left panel) which has just started; (3) implementation of a new geographical configuration and model geometry on the Atlantic/Iberian domain (AROME ATM, 2.5km, 90L) that will provide the initial and lateral boundary conditions to a higher resolution version of AROME-MAD (1.3km, 90L) over the Madeira archipelago (central panel below), expected for early Summer; (4) implementation of 3 hour cycling of the AROME combined (OI_MAIN+3D-Var) DA solution over ATM domain (central right panel).



A combined solution of CANARI-OI MAIN (Giard & Bazile, 2000) + 3D-Var DA is being tuned and validated on ECMWF computing platforms for AROME/PT2 and AROME/MAD (using CY43T2 and ARPEGE as coupling model): the preliminary validation of CY43T2_bf10 forecasts for AROME/PT2 initialised by surface DA has shown a slight improvement on the screen level parameters when regional SYNOP is assimilated; furthermore, the preliminary validation of CY43T2_bf10 forecasts for AROME/PT2 initialised by combined (surface+upper-air) DA has shown a neutral or slightly improvement on screen level parameters, especially the 2-metre temperature (see illustration below), when only regional GTS SYNOP data is assimilated (2-metre temperature and 2-metre relative humidity). The validation of the same solution under the assimilation of other observation types, like radiosonde profiles, AMDAR and weather radar is on-going.



up to 169 weather stations (after 10 days cycling)



PyroC.pt - Modelling Wildfires for risk assessment and pyro-convection in Portugal

leandro.oliveira@ipma.pt, joao.rio@ipma.pt, manuel.lopes@ipma.pt, maria.monteiro@ipma.pt

PyroC.pt - Advanced wildfire modelling for risk assessment and pyro-convection understanding in Portugal, a project from the University of Évora (PCIF/MPG/0175/2019), with grants from the Portuguese Foundation for Science and Technology is a collaborative project where the Portuguese Team is involved. In fact, Portugal is a territory prone to the ignition and propagation of wildfires. The purpose of this project is to obtain a better representation of pyro-convection in numerical modelling. The aim of the project work package M3 - First forecast using the AROME model coupled with "SURFEX - Fuel", under the responsibility of IPMA, consists on the validation of the AROME operational configuration over mainland Portugal considering the fuel state, namely live and dead fuel load, and respective moisture contents. This information is essential to produce the adequate state of the surface needed to

Edit a Special Issue	
Article Menu	
Article Overview	
 Abstract Open Access and Permissions 	
Share and Cite	

by 😵 Maria José Monteiro ^{1,2,*} ⊠ 💿, 😵 Flavio T. Couto ^{3,4}, 😵 Mariana Bernardino ², 😭 Rita M. Cardoso ⁵ [©], S David Carvalho ^{6,7} [©], S João P. A. Martins ^{1,5} [©], S João A. Santos ⁸ [©], S José Luís Argain ⁹ [©] and Rui Salgado ^{3,4} [©]

 view
 1
 Instituto Português do Mar e da Atmosfera, I.P., Rua C do Aeroporto, 1749-077 Lisboa, Portugal

 2
 CENTEC—Centre for Marine Technology and Ocean Engineering, Instituto Superior Técnico, Universidade de Lisboa, 1049-001 Lisboa, Portugal

 ss and Permissions
 3

 cura
 3

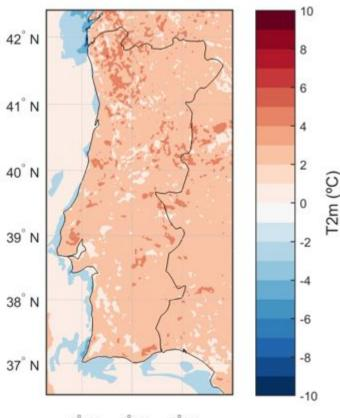
The workshop "Numerical Weather Prediction in Portugal, 2021", was dedicated to the surface-atmosphere interaction, gathering several Portuguese groups on NWP and also the presence of four invited speakers which are scientists from forefront European organizations: Clément Albergel (ESA), Gianpaolo Franco (ECMWF), Patrick Samuelsson (ACCORD) and Tânia Casal (ESA). As an immediate outcome, an article was published at the Atmosphere journal.

Other collaborative projects involving the Portuguese team: . DEODE - Destination Earth On-Demand Extremes, funded by the EU

. EUMETNET A3.13 Study, on the Forecast Sensitivity Impact (FSOI) to Radiosondes

. SmokeStorm - Forecasting and Communicating Wildland Fire Smoke Effects, a project lead by University of Aveiro (PCIF/MPG/0147/2019, with grants from the Portuguese Foundation for Science and Technology fire-atmosphere coupled models (e.g., MesoNH/ForeFire, Filippi et al., 2009, 2018).

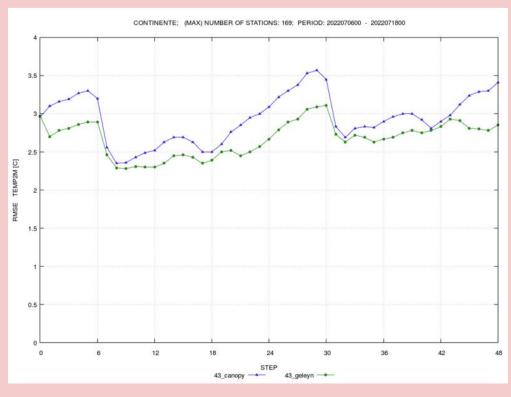
T2m AROME Cy43t2 Diff Canopy - Geleyn 13/07/2022 Step 06



9[°]W 8[°]W 7[°]W

Wildfire propagation depends on several factors, namely favorable conditions of temperature, humidity and wind near the surface. Thus, the adequate forecast of these parameters becomes relevant in fire prevention and mitigation strategies. In the context of the PyroC.pt, the forecast of near-surface parameters in the AROME model is done using the Geleyn (1988) and CANOPY (Le Moigne, 2009) options. A validation of the forecasts was done in a very warm period in July 2022, using around 169 weather stations in mainland Portugal (see right-hand side panel). Preliminary results suggest that the forecasts of 2-metre temperature, 2-metre relative humidity and 10-metre wind speed using the CANOPY options have a higher RMSE than the ones using Geleyn (1998). Likewise, the bias is overall positive and the largest differences are detected in the nighttime period.

Spatial distribution of the difference in the 2 m temperature forecasts, when two different screen-level diagnostics are used (CANOPY and Geleyn, 1988). Data from the OO UTC AROME-PT2 forecast on 13 july 2022, which was within a very warm period. The results show that differences can reach up to 5° C at O6 UTC.



RMSE of the 2 m temperature from OO UTC AROME-PT2 forecasts (dynamical adaptation). Results using data from 169 weather stations, for the period O6 Jul 2022 - 18 Jul 2022. The two diagnostics used are Geleyn (1988) - green line and CANOPY, blue line.

GELEYN, J.-F. (1988): Interpolation of wind, temperature and humidity values from model levels to the height of measurement. Tellus A, 40^a: 347-351. https://doi.org/10.1111/j.1600-0870.1988.tb00352.x; Giard, D., & Bazile, E. (2000): Implementation of a new assimilation scheme for soil and surface variables in a global NWP model. Monthly Weather Review, 128, 997-1015. Filippi, J.-B., Bosseur, F., Mari, C., Le Moigne, P., Cuenot, B., Veynante, D., Cariolle, D., & Balbi, J.-H. (2009): Coupled atmosphere–wildland fire modelling. J. Adv. Model. Earth Syst. 2. https://doi.org/10.3894/JAMES.2009.1.11; Filippi, J.-B., Bosseur, F., Mari, C., & Lac, C. (2018): Simulation of a Large Wildfire in a Coupled Fire-Atmosphere Model. Atmosphere. 9(6), 218. https://doi.org/10.3390/atmos9060218; Le Moigne, Patrick. (2009): SURFEX scientific documentation. 87. 211. https://www.researchgate.net/publication/200471711 SURFEX scientific documentation.

Instituto Português do Mar e da Atmosfera, I. P. Rua C – Aeroporto de Lisboa 1749-077 Lisboa – Portugal Tel.: (351) 21 844 7000 Fax: (351) 21 840 2370 e-mail: informacoes@meteo.pt URL: http://www.meteo.pt